

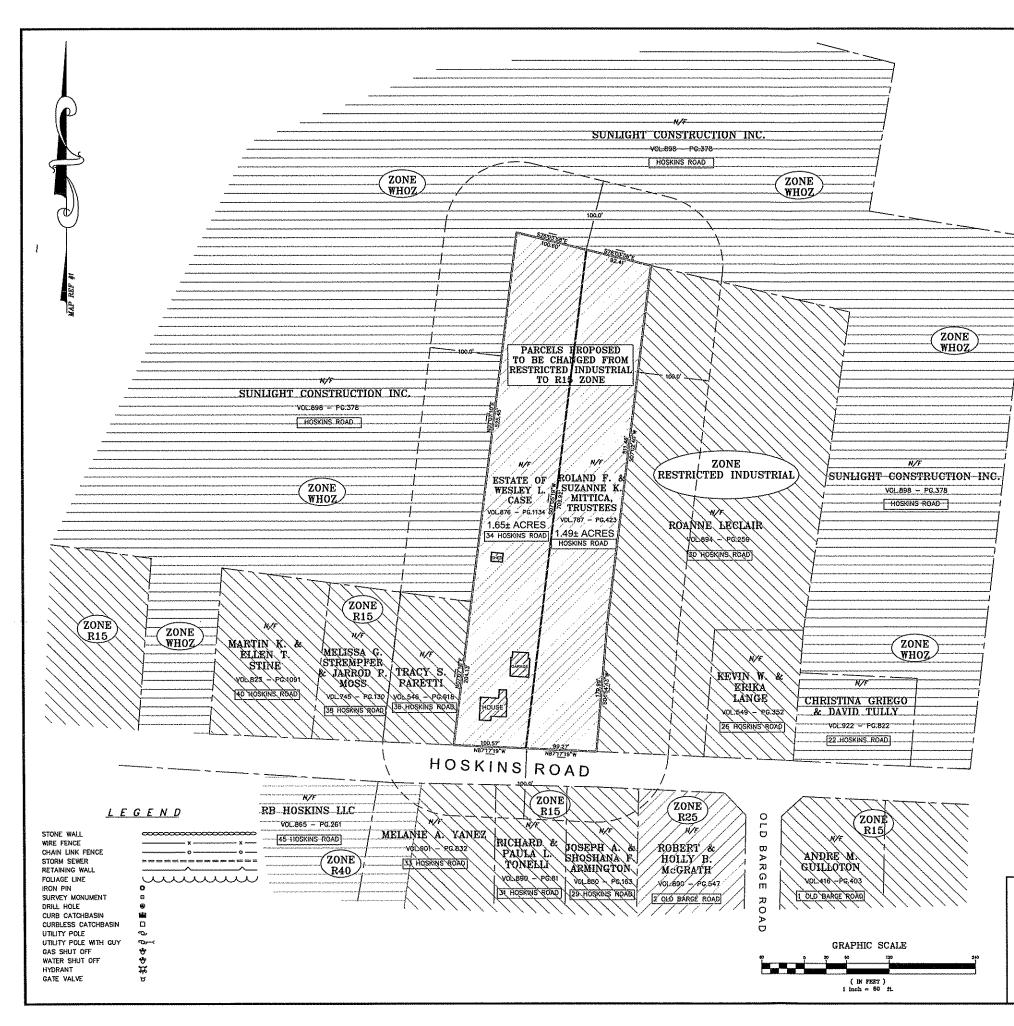
Town of Simsbury Planning DEPARTMENT

Office of Community Planning and Development - Zoning Commission A pplication

date: <u>3-13-2020</u> fee: <u>s</u>	690 CK#:	5016 APP#: 70-05	·/
PROPERTY ADDRESS: 32 Hoski			
NAME OF OWNER: Suzavum My	,		
MAILING ADDRESS: 74 Hadley T		•	***************************************
EMAIL ADDRESS: /eouis Case @ Ve			 3/4/2.
NAME OF AGENT: Lews Case			
MAILING ADDRESS: 74 Hadley		La ONTE	
EMAIL ADDRESS: Leuro Case O.	VANIZM 18 at	TELEPHONE # 278-273.3/	
EMAIL ADDRESS: /ewp Cace & zoning district:	2011 600-1917	32=1.49 9cm/134=1.62 LOT AREA: SQ FT/ACI	ZA ≥ <i>9€</i> ~e RES
Does this site have wetlands? YES	Have you applie	ed for a wetlands permit? TYES WN	10
REQUESTED ACTION (PLEASE CHECK A	APPROPRIATE BOX):		
TEXT AMENDMENT: Please attack	h proposed changes, including Articles a cant hereby requests a public hearing pu icant hereby requests IFINAL ISITE PLAN	ged from zone I I to zone R 15 and Sections, and purposes. arsuant to Article, Section N AMENDMENT pursuant to Article 5, Sect	•
NOTE: Each application must fully comply Commission. Each application for zone chi abutting property owners and all property	ange and/or special exception shall	l include a list of names and addresses of	
A check payable to the Town of Simsbury r (folded) sets of plans and eleven (11) copi you have a PDF of your plans, we would ap Significant Publicant In	nust accompany this original signeres of the completed application and operation are preciate a copy of that sent to bark	d and dated application. Six (6) complete nd correspondence must also be included.	
Leife Case - Trustee	3-13-2020 Long	2 3-13-2020	o.
Signature of Owner Date	Signature of Ag	•	
Telephone (860) 658-3245	www.simsbury-ct.gov	933 I-Topmeadow Simsbury, CT (

EXHIBIT 1

690,,00



Map References

- 1."PREPARED FOR GIRARD & CALAFIORE HOSKINS ROAD PARCELS NORTH SIDE HOSKINS ROAD, SIMSBURY, CONN.", scale 1° = 100', deted February 5, 1985 and prepared by Ed Lolly and Associates.
- 2."SUBDIMISION PLAN 1 PROPERTY OF GIRARD BROTHERS CORPORATION & WESLEY L. CASE 34-52 HOSKINS ROAD SIMSBURY, CONN", scale 1* = 100°, dated June 16, 1993 and prepared by Ed Lolly and Associates, Inc.
- 3. "SITE PLAN PREPARED FOR HOSKINS NORTH HOSKINS ROAD SIMSBURY, CONNECTICUT", scale 1" = 100', dated February 26, 1996 and prepared by Ed Lelly and Associates, Inc.
- 4. "BOUNDARY PLAN -- PREPARED FOR -- RICHARD M. CALAFIORE -- 22 HOSKINS ROAD -- SIMSBURY, CONNECTICUT", scale 1" == 50', doted 08-25-04 and prepared by Tarbell, Heintz & Assoc., Inc.

NOTES

 THIS PLAN WAS COMPILED FROM OTHER MAPS, RECORD RESEARCH OR OTHER SOURCES OF INFORMATION, IT IS NOT TO BE CONSTRUED AS HAVING BEEN OBTAINED AS THE RESULT OF A FIELD SURVEY, AND IS SUBJECT TO SUCH CHANGE AS AN ACCURATE FIELD SURVEY MAY DISCLOSE.

2. THIS SURVEY HAS BEEN PREPARED PURSUANT TO THE REGULATIONS OF CONNECTICUT STATE AGENCIES SECTIONS 20-3005-20 AND THE "STANDARDS FOR SURVEYS AND MAPS IN THE STATE OF CONNECTICUT" AS ADOPTED BY THE CONNECTICUT ASSOCIATION OF LAND SURVEYORS, INCORPORATED ON SEPTEMBER 26, 1998.

3. NOT ALL IMPROVEMENTS SHOWN.

4. UNDERGROUND UTILITIES, STRUCTURE AND FACILITY LOCATIONS DEPICTED AND NOTED HEREON HAVE BEEN COMPILED, IN PART, FROM RECORD MAPPING SUPPLIED BY THE RESPECTIVE UTILITY COMPANIES OR GOVERNMENTAL AGENCIES, FROM PAROLE TESTIMONY AND FROM OTHER SOURCES. THESE LOCATIONS ARE APPROXIMATE AND OTHER SUCH FEATURES MAY EXIST UNKNOWN TO DUFOUR SURVEYING ASSOCIATES, THE SIZE, LOCATION AND EXISTENCE OF ALL SUCH FEATURES MUST BE FIELD DETERMINED AND VERIFIED BY THE APPROPRIATE AUTHORITIES PRIOR TO CONSTRUCTION. CALL BEFORE YOU DIG 1-800-922-4495

TO MY KNOWLEDGE AND BELIEF, THIS MAP IS SUBSTANTIALLY CORRECT AS NOTED HEREOM, THIS MAP AND SHIWEY WHEE PREPARED IN ACCORDANCE WITH THE STANDARDS OF A CLASS OF THE CODE OF PRACTICE FOR STANDARDS OF ACCURACY OF SURVEYS AND MAPS, ADOPTED SEPT. 28, 1996 AS AMENICED BY THE CONNECTICUT ASSOCIATION OF LAND SURVEYORS, INCORPORATED,

CARMINE J. MATRASCIA - L.S. #70219 NOT VALID WITHOUT EMPOSSED SEAL

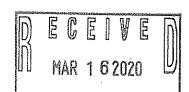


COMPILATION PLAN PROPOSED ZONE CHANGE MAP PREPAREO FOR: LEWIS CASE & ROLAND F, MITTICA 34 HOSKINS ROAD, SIMSBURY, CONNECTICUT

SCALE: 1'=60' APPROVED: CAPMINE J. MATRASCIA-L.S. #10219

DATE: 60:26-2020 J.08 NO.: 19-11 FILE NO.: \(\frac{1}{2}\)

DUFOUR SURVEYING LLC 575 NORTH AVAIN STREET BRISTOL, CONNECTICUT 692-314-0502, 892-734-0522



List of Abutters of 32 Hoskins Road and 34 Hoskins Road

ist of Abutters of 32 Hoskins Road and 34 Hoskins Road			TOWN OF SIMSBURY	
Abutter	Abutting Property	Contact Informatio	PLANNING DEPART	MENT
Roanne Leclair	30 Hoskins Road	30 Hoskins,		
		Simsbury, CT 0607	0	
Suzanne Mittica, Trustee	32 Hoskins Road 3180 Santa Maria		rive	
Mittica Family Trust		Concord, CA 94518	}	_
Lewis Case, Trustee,	34 Hoskins Road	34 Hoskins,		
Estate of Wesley L Case		Simsbury, CT 0607	0	_
Tracey S. Paretti	36 Hoskins Road	36 Hoskins,		
		Simsbury, CT 0607	0	_
Joseph A and Shoshana F.	29 Hoskins Road	29 Hoskins,		
Armington		Simsbury, CT 0607	0	_
Rick and Paula Tonelli	31 Hoskins Road	31 Hoskins,		
		Simsbury, CT 0607	<u>'0</u>	_
Melanie A. Yanez	33 Hoskins Road	33 Hoskins,		1
		Simsbury, CT 0607		
Cambridge Court	20 Hoskins Road	Bill Farrigno - 860-2		
Simsbury, CT 06070	Abuts rear of property	Sunlight Construction	on	
860-424-6648		PO 748		
kbarnett@bhhsne.com		Avon, CT 06001	***************************************	_

EXHIBIT 3

32-34 Hoskins Zone Change Proposal

The map below shows the properties on Hoskins Road. The 34 Hoskins property is a 161 vacre parcel/ENT zoned I1 and has a house that is located near the road. The house has a setback from the road similar to the 28, 30, 36, 38, and 40 Hoskins properties. The 36, 38, and 40 properties are ½ acre and zoned R15.

TOWN OF SIMSBURY

We would like to change the zoning of 34 Hoskins to R15 and sell the house with a ½ acre lot like 36, 38, and 40 Hoskins and then sell the remaining 1.11 acres to the owner of 32 Hoskins Road. Since 32 Hoskins is I1, we need to change its zoning to R15 also.

The red line on the map below on 34 Hoskins Road indicates the split of the 34 Hoskins property with the front ½ acre becoming the lot for the residence at 34 Hoskins and the remaining 1.11 acre rear portion being sold to the 32 Hoskins property.

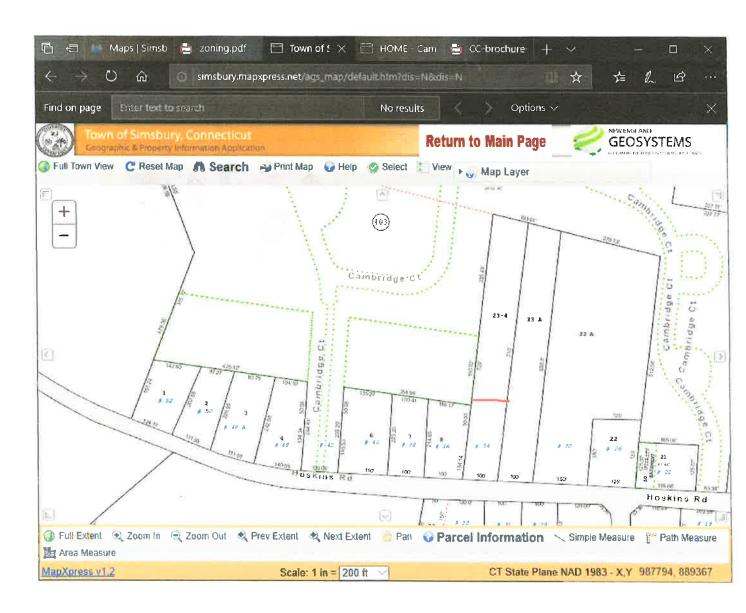
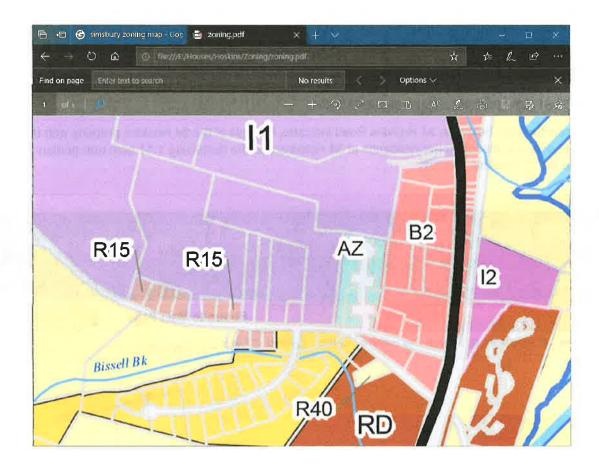


Illustration of Current Zoning



Thank you

Lewis Case 74 Hadley Road Framingham, MA 01701 Mobile: 978-273-3142 Home: 508-877-6731

lewiscase@verizon.net